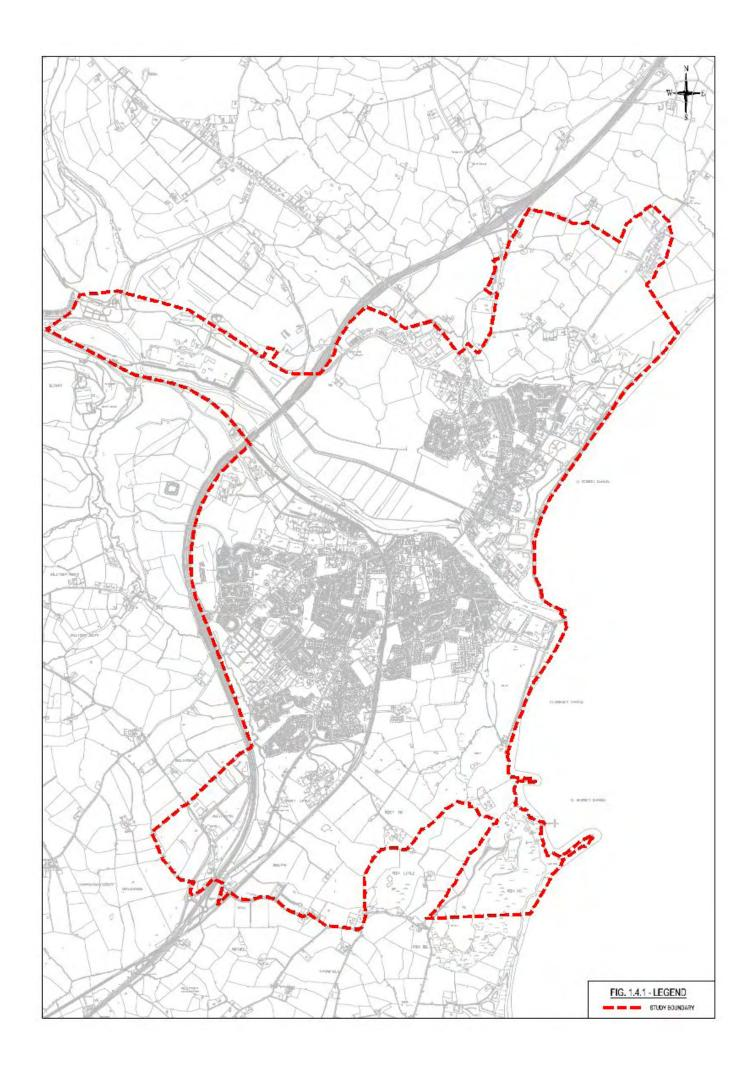


Appendix A – Figure 1.4.1: Study Area








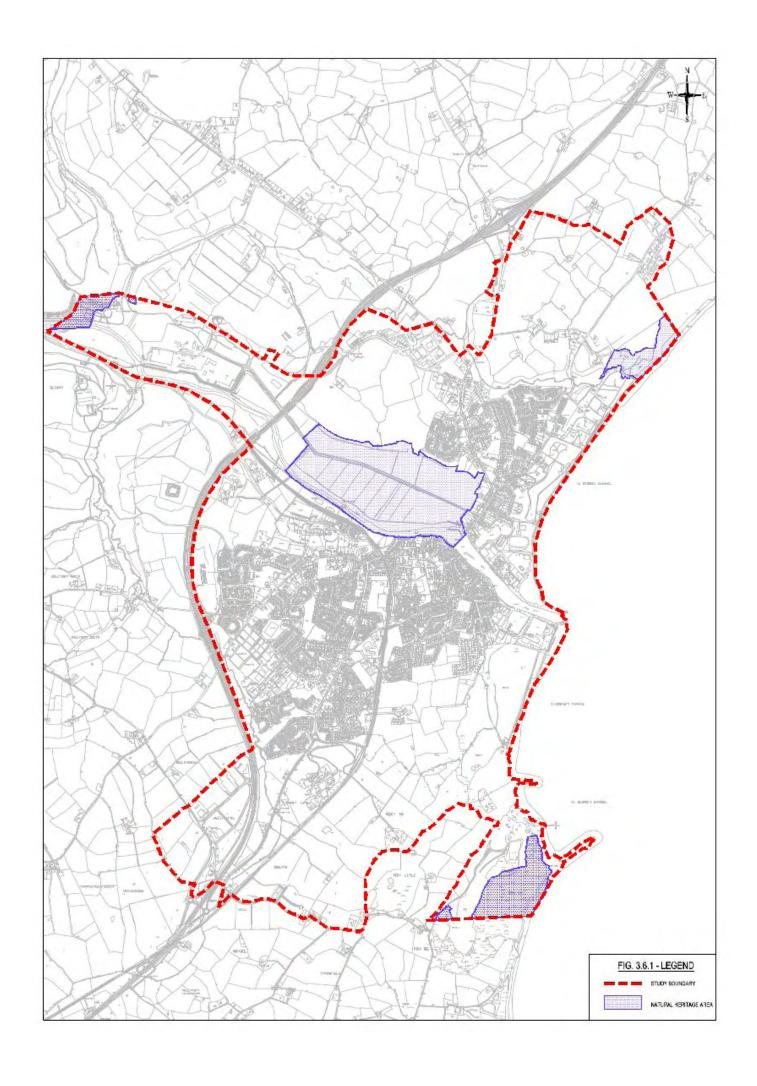








Appendix B – Figure 3.6.1: Ecological Areas












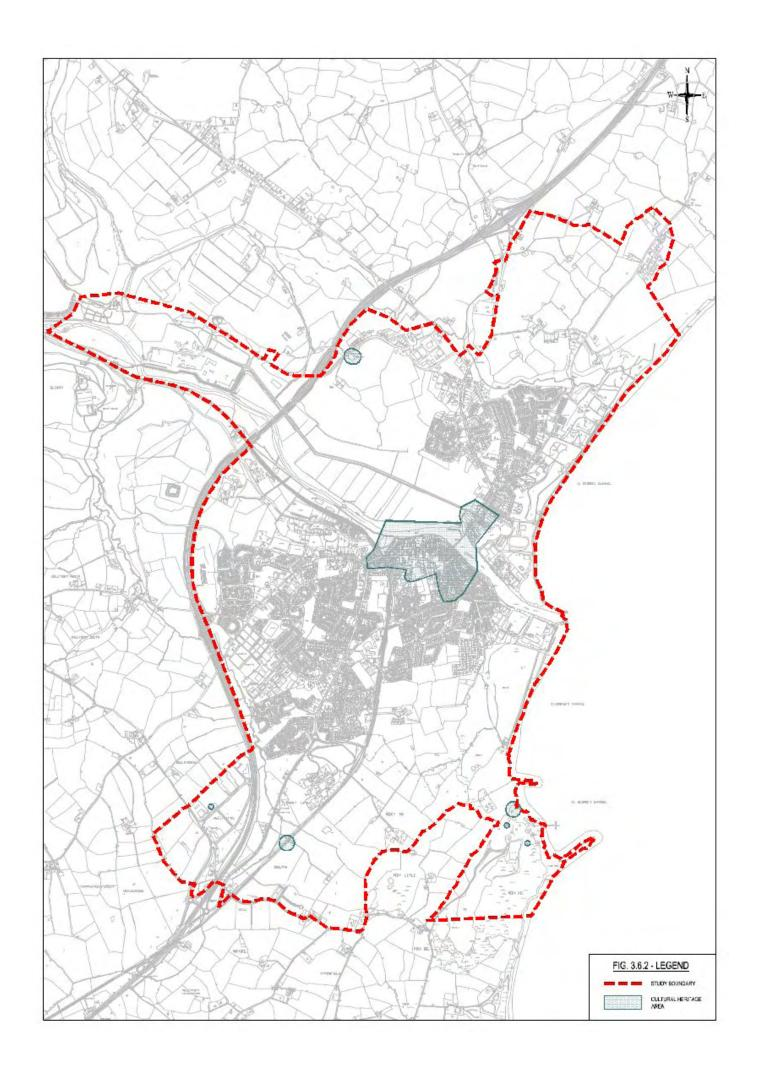




Appendix C – Figure 3.6.2:

Cultural Heritage

Areas














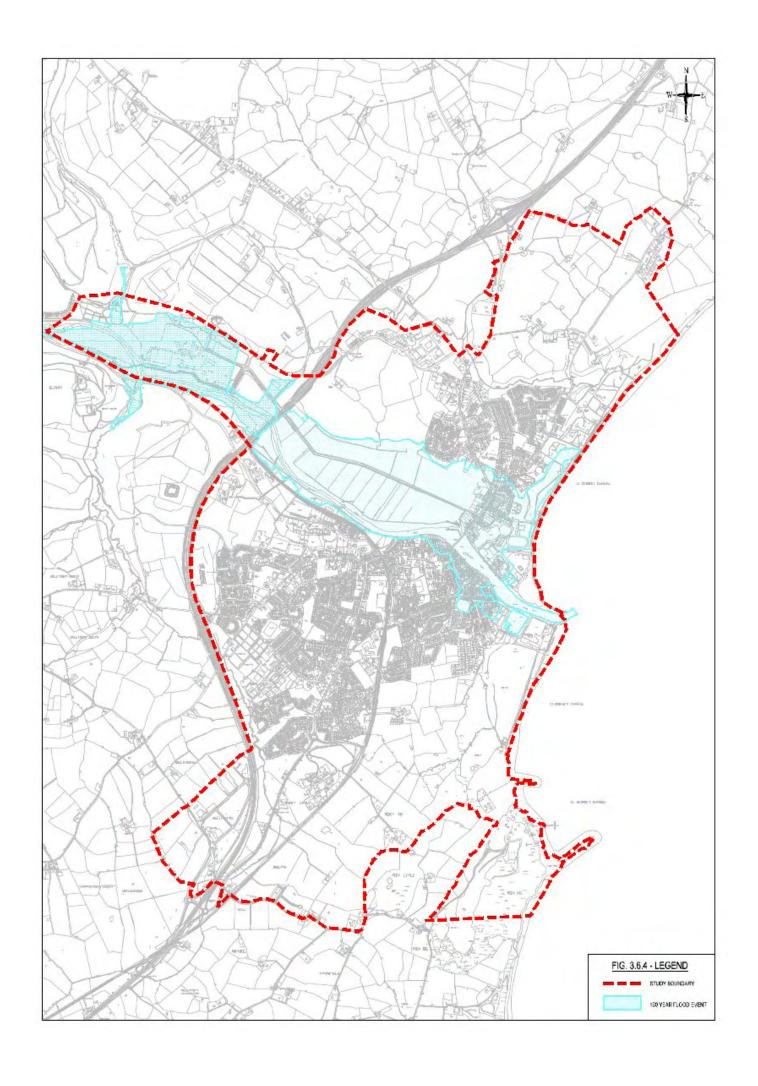


Appendix D – Figure 3.6.4:

Protected Water

Bodies/Flood Study

Areas








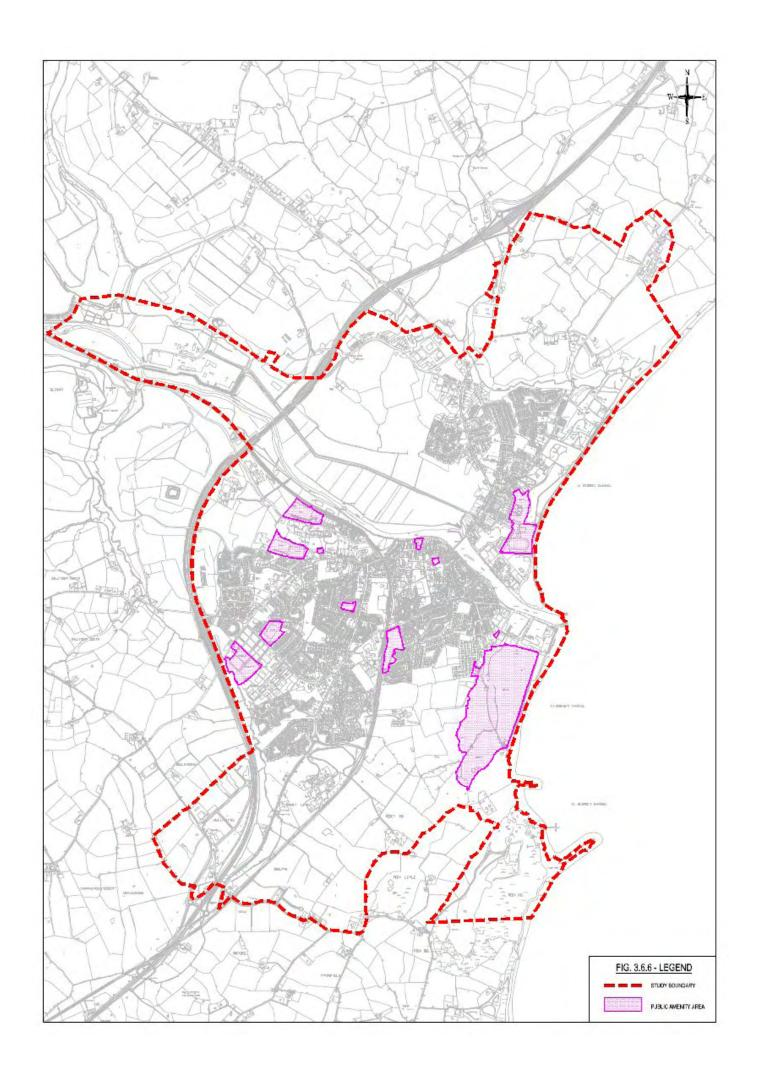








Appendix E – Figure 3.6.6: Social Amenity Areas












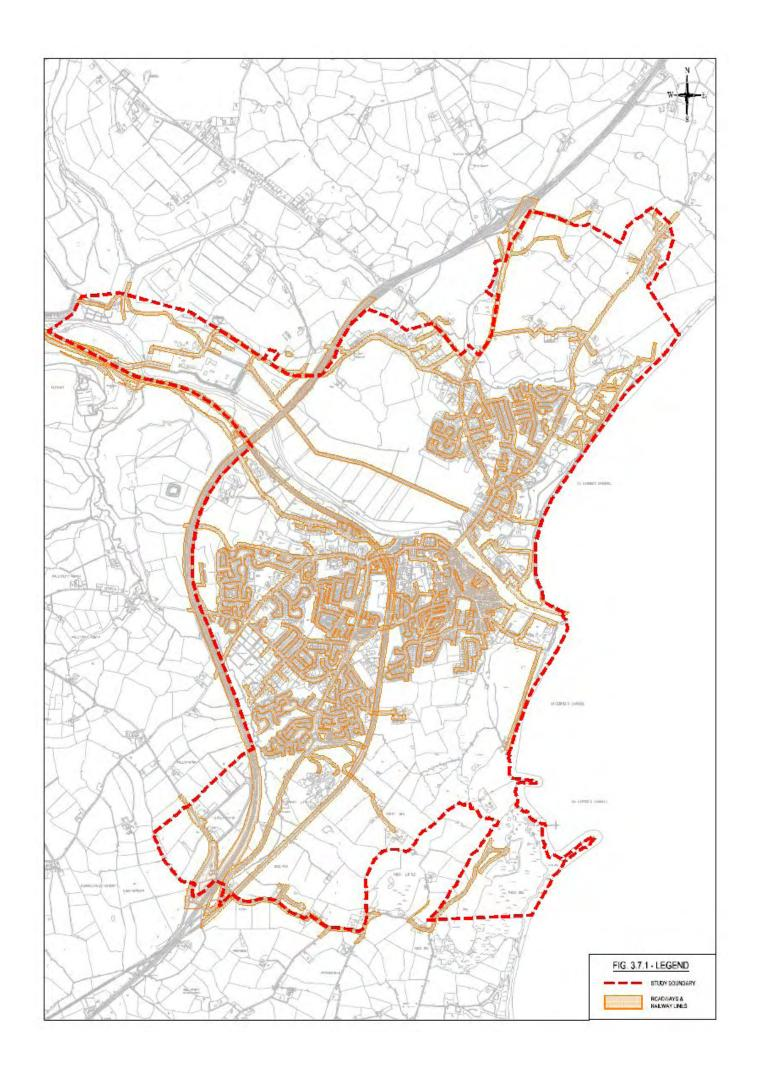




Appendix F – Figure 3.7.1:

Transport Corridors 
Roadways & Railway

Lines
















Appendix G – Figure 3.7.2:

Sensitive Receptors

& Appropriate Buffer

Zones

